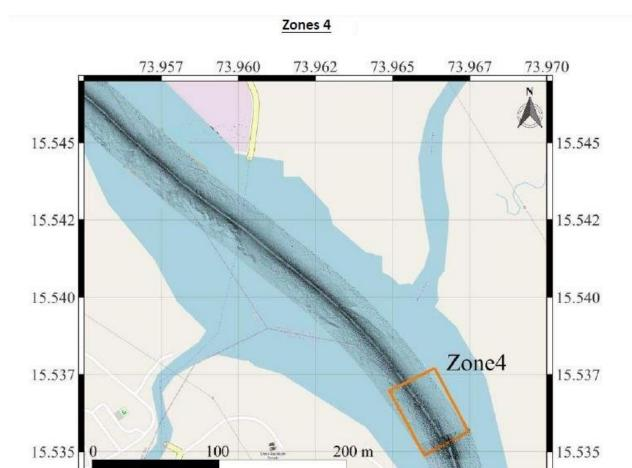
ZONES FOR PERMITS FOR SAND MINING

| Sr. No. | River | Zone | Location |
|---------|---------|------|---------------------------|
| 1 | Zuari | 2 | Near Borim Village |
| 2 | Zuari | 3 | Near Shiroda Village |
| 3 | Zuari | 5 | Near Panchawadi Village |
| 4 | Zuari | 6 | Near Panchawadi Village |
| 5 | Zuari | 7 | Near Panchawadi Village |
| | | | Near Goa |
| 6 | Mandovi | 4 | Shipbuilding,Amona |
| 7 | Mandovi | 5 | Near Amona Village |
| | | | Near Barge Loading Point, |
| 8 | Mandovi | 6 | Amona |
| 9 | Mandovi | 7 | Near Betqui Village |
| | | | Near Rampurush |
| 10 | Mandovi | 8 | Temple, Volvoi |
| 11 | Mandovi | 9 | Near Savoi-Verem Village |
| | | | Near Erkan Concan, Savoi |
| 12 | Mandovi | 10 | Verem |

MANDOVI RIVER ZONE LOCATIONS



Zone-4 Block Coordinates

73.962

73.965

73.960

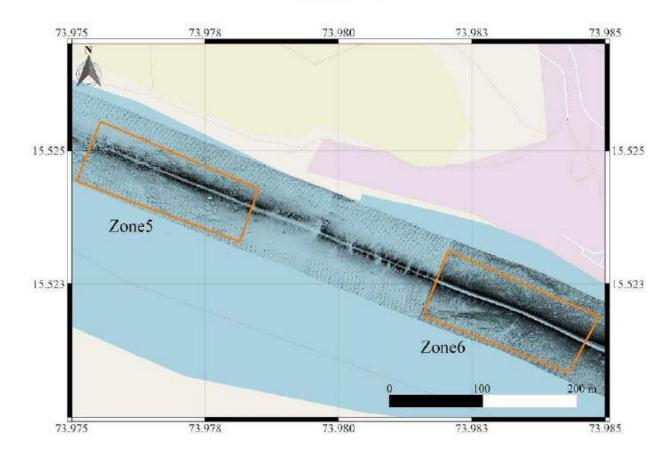
73.957

73.970

73.967

| S.No. | Longitude | Latitude |
|-------|-----------|----------|
| 1 | 73.96746 | 15.53564 |
| 2 | 73.96603 | 15.53487 |
| 3 | 73.96489 | 15.53696 |
| 4 | 73.96636 | 15.53770 |

Zones 5 - 6



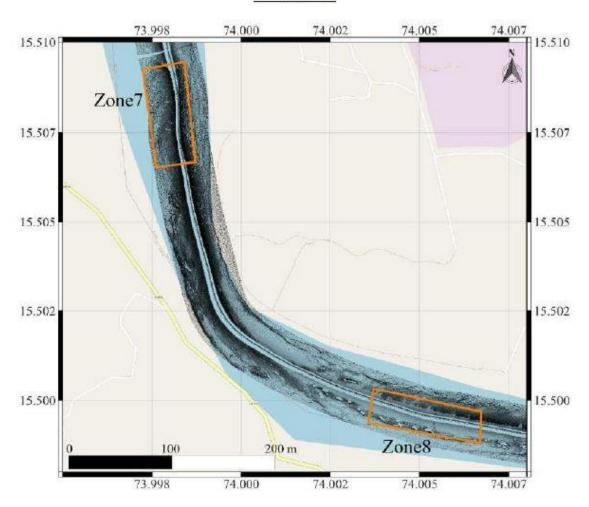
Zone-5 Block Coordinates

| S.No. | Longitude | Latitude |
|-------|-----------|----------|
| 1 | 73.9785 | 15.52428 |
| 2 | 73.97815 | 15.52329 |
| 3 | 73.97509 | 15.52442 |
| 4 | 73.97554 | 15.52554 |

Zone-6 Block Coordinates

| S.No. | Longitude | Latitude |
|-------|-----------|----------|
| 1 | 73.98488 | 15.52188 |
| 2 | 73.98432 | 15.52083 |
| 3 | 73.98158 | 15.52190 |
| 4 | 73.98205 | 15.52312 |

Zones 7 - 8



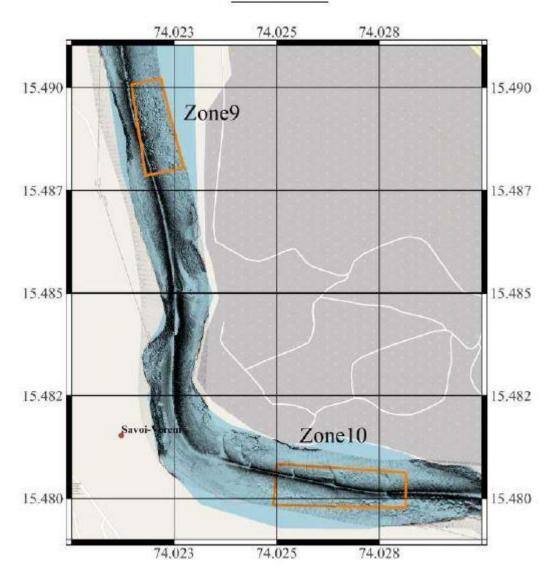
Zone-7 Block Coordinates

| S.No. | Longitude | Latitude |
|-------|-----------|----------|
| 1 | 73.99872 | 15.50668 |
| 2 | 73.99761 | 15.50653 |
| 3 | 73.99724 | 15.50927 |
| 4 | 73.9984 | 15.50948 |

Zone-8 Block Coordinates

| S.No. | Longitude | Latitude |
|-------|-----------|----------|
| 1 | 74.00673 | 15.49968 |
| 2 | 74.00669 | 15.49881 |
| 3 | 74.00356 | 15.49937 |
| 4 | 74.00370 | 15.50032 |

Zones 9 - 10



Zone-9 Block Coordinates

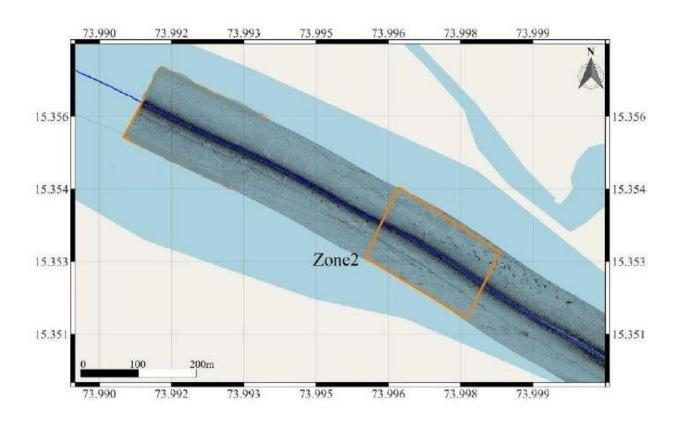
| S.No. | Longitude | Latitude |
|-------|-----------|----------|
| 1 | 74.02274 | 15.48805 |
| 2 | 74.02181 | 15.48786 |
| 3 | 74.02146 | 15.49007 |
| 4 | 74.02218 | 15.49022 |

Zone-10 Block Coordinates

| S.No. | Longitude | Latitude |
|-------|-----------|----------|
| 1 | 74.02815 | 15.48062 |
| 2 | 74.02814 | 15.47977 |
| 3 | 74.02492 | 15.47983 |
| 4 | 74.02500 | 15.48083 |

ZUARI RIVER ZONE LOCATIONS

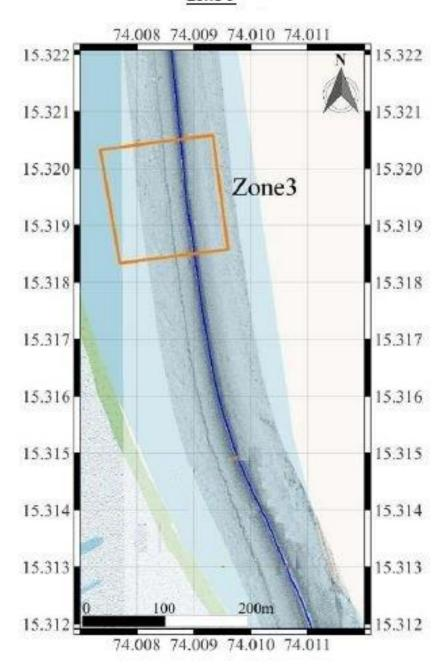
Zone 2



Zone-2 Block Coordinates

| S. No. | Longitude (°E) | Latitude (°N) |
|--------|----------------|---------------|
| 1 | 73.998813 | 15.35269736 |
| 2 | 73.99812745 | 15.35132459 |
| 3 | 73.9960186 | 15.35258494 |
| 4 | 73.99670607 | 15.35403854 |

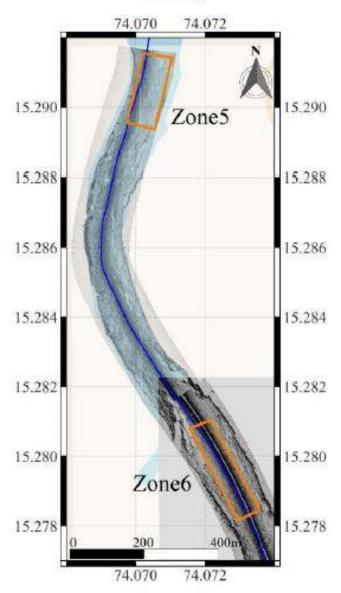
Zone 3



Zone - 3 Block Coordinates

| S. No. | Longitude (°E) | Latitude (°N) |
|--------|----------------|---------------|
| 1 | 74.0096 | 15.31858 |
| 2 | 74.0077 | 15.31834 |
| 3 | 74.00736 | 15.32033 |
| 4 | 74.00933 | 15.32059 |

Zone 5 – 6



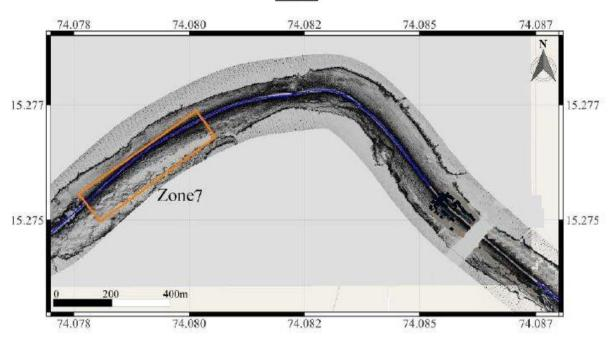
Zone - 5 Block Coordinates

| S. No. | Longitude (°E) | Latitude (°N) |
|--------|----------------|---------------|
| 1 | 74.07104978 | 15.29142089 |
| 2 | 74.07078793 | 15.29022856 |
| 3 | 74.07010527 | 15.29035013 |
| 4 | 74.07038114 | 15.29150505 |

Zone - 6 Block Coordinates

| S. No. | Longitude (°E) | Latitude (°N) |
|--------|----------------|---------------|
| 1 | 74.07356768 | 15.2784579 |
| 2 | 74.07295048 | 15.2781586 |
| 3 | 74.0715571 | 15.2808098 |
| 4 | 74.0721556 | 15.2810342 |

Zone 7



Zone - 7 Block Coordinates

| S. No. | Longitude (°E) | Latitude (°N) |
|--------|----------------------------|-------------------------|
| 1 | 74.08056965 74.07806811 | 15.276798 15.2749698 |
| | | |
| 4 | 74.08015818 | 15.2773684 |